Resilience of Distributed Infrastructure 2015-2019

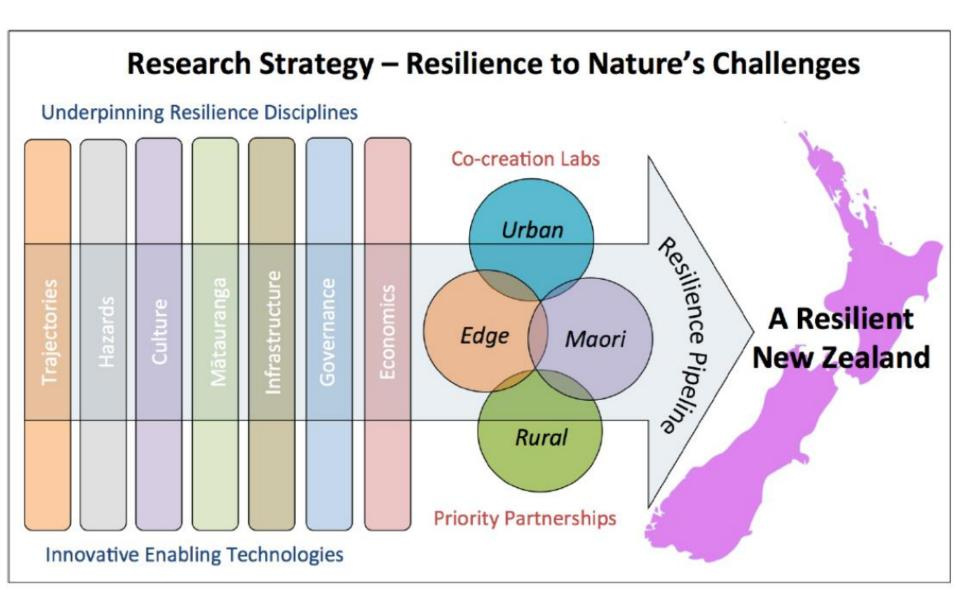
- Infrastructure Advisory Group Meeting
- Feb 2019

- More Info:
- https://wiki.canterbury.ac.nz/display/QuakeCore/Special+Project+1%3A+Spatially-distributed+Infrastructure

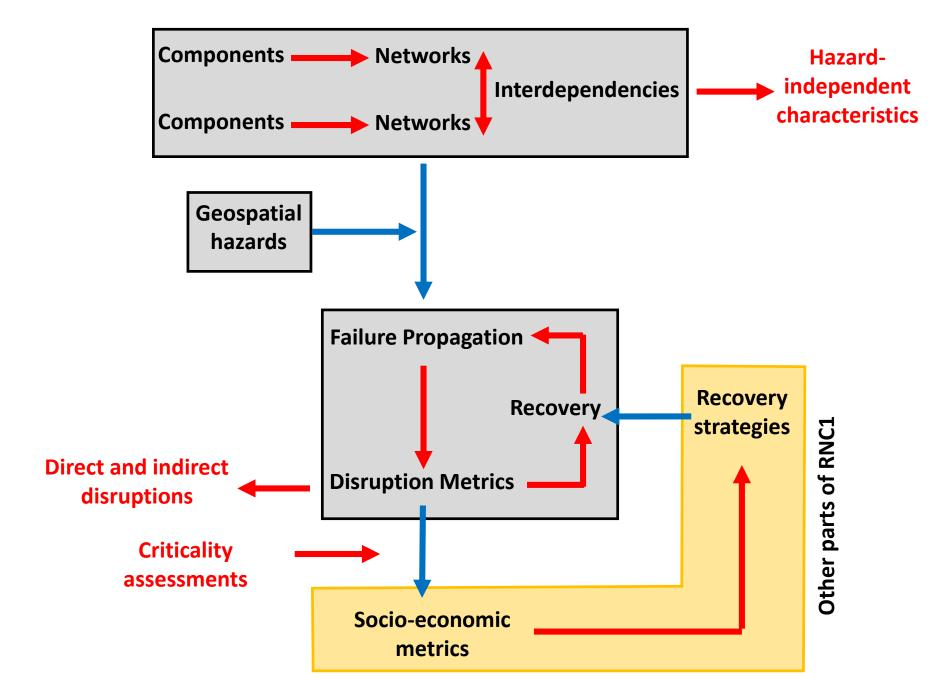




RNC1 Old Structure



Distributed Infrastructure Structure



Immediate Team

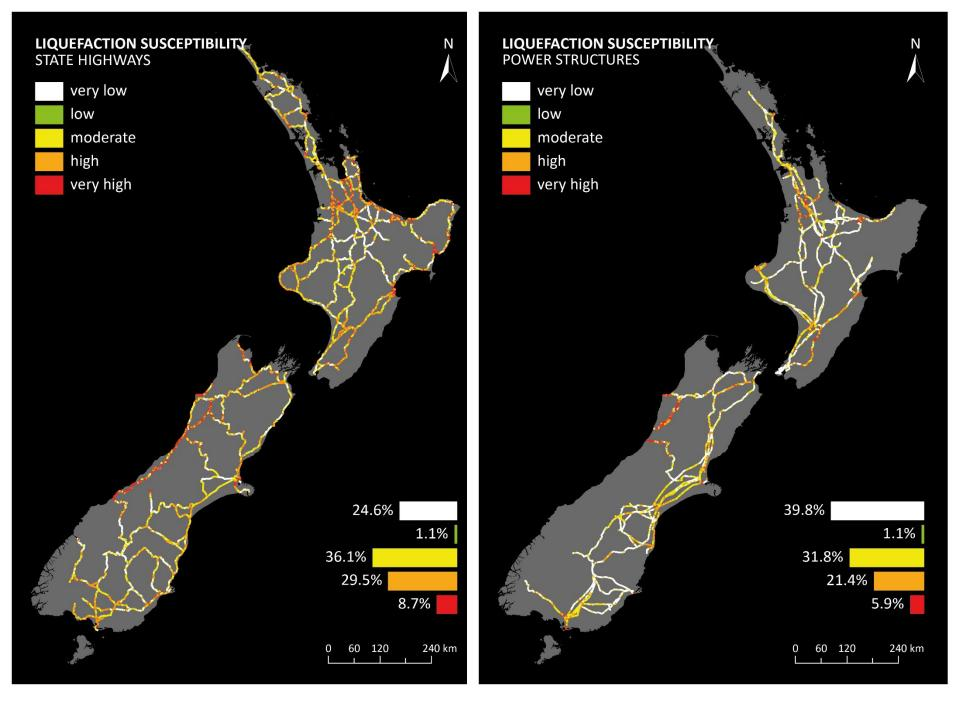
- Wotherspoon, Costello, Ranjitkar, Nair, Shamseldin, Whittaker, Chowdhury, Austin (UoA)
- Bradley, Hughes, Blake, Giovinazzi, M. Wilson, T. Wilson (UoC)
- Ivory (WSP-Opus)
- Stevenson (Res Orgs)
- Crawford-Flett (QC)
- Paulik, Popovich (NIWA)
- Uma (GNS)
- Fairclough (Neoleaf)
- Strong collaborations with QuakeCoRE, AF8, NIWA throughout and with wider ground of researchers

Infrastructure Statistics to Date


- Students (direct)
 - 10 PhD
 - 6 Masters
 - 2 Post-Doc
 - 25+ undergraduate projects
- Over \$1 million co-funding
- Over 50 partner meetings
- Over 50 presentations
- 20+ publications/reports

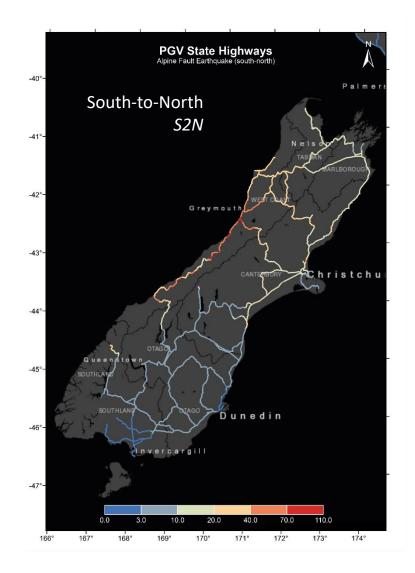
Geospatial Hazards

- National/regional geospatial hazard simulation ground shaking, liquefaction, landslides
 - Automated mapping onto infrastructure networks for scenarios/return period shaking

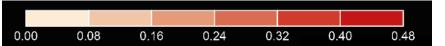


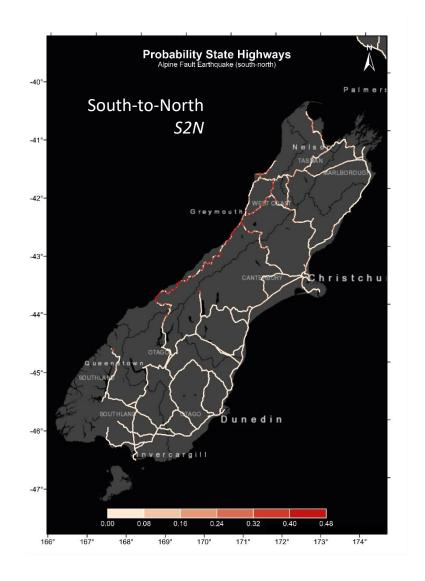
PGV (cm/s)





Liquefaction Probability





Transport

MoT Kaikōura project

COMPLETE

- An evaluation of transport sector responses to the Kaikōura earthquake, New Zealand
- Urban Road Criticality Framework (AT)

COMPLETE

- Update of existing framework to account for critical facility access
- Operational Resilience Assessment of a Rural Road Network (NZ Transport Agency)
 - South Island Transport Model Complete
 - Kaikoura EQ and Alpine Fault
- Auckland Transport Model (AT, NZ Police)
 - Model Complete

End 2019

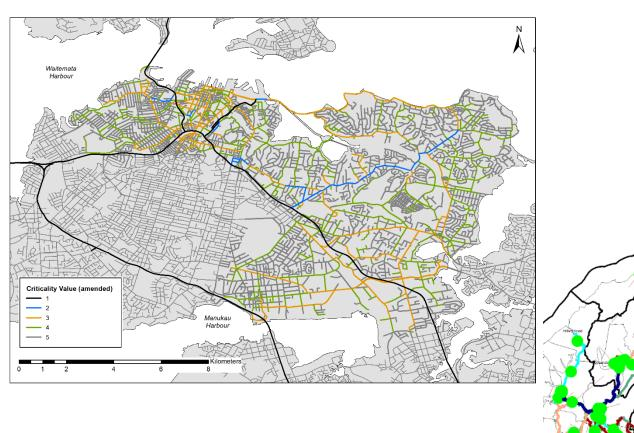
Volcanic eruption evacuation

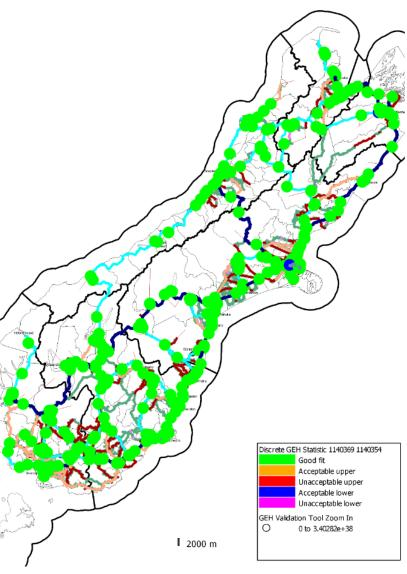
Transport

- NZ specific bridge fragility models (NZ Transport Agency)
 - Historic seismic performance COMPLETE
 - Seismic and tsunami loading
 End 2019
- Port Tsunami Exposure (Port Companies)
 - Scenario Propagation Modelling
 - Component Mapping

COMPLETE

Transport





Electricity

COMPLETE

 Electric power distribution system resilience modelling toolbox (Westpower and Transpower)

 A Framework for Islanded Microgrid Operation after Hazard Events (Westpower)

 Effective Power Restoration Practices following extreme natural hazards (Westpower)

Electricity

End 2019

- Seismic fragility of buried HV cables (with Orion)
 - Development of performance dataset from Canterbury earthquake sequence

Mid 2019

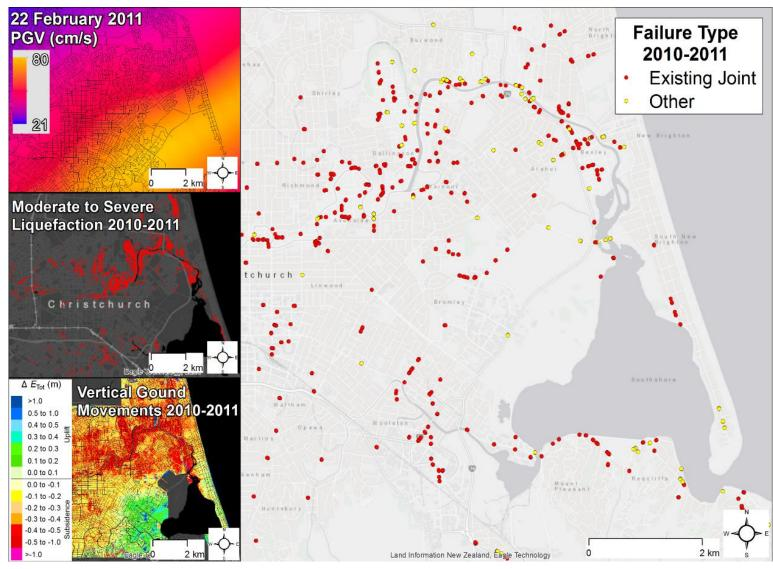
- Electric power criticality and resilience (EEA)
 - Build on Transport and other frameworks
- Tsunami impacts (Orion)

Mid 2019

- Component fragility modelling electricity
- Electricity network and recovery 2020

• Wind farm hazard assessment (initial) COMPLETE

Electricity



3 Waters

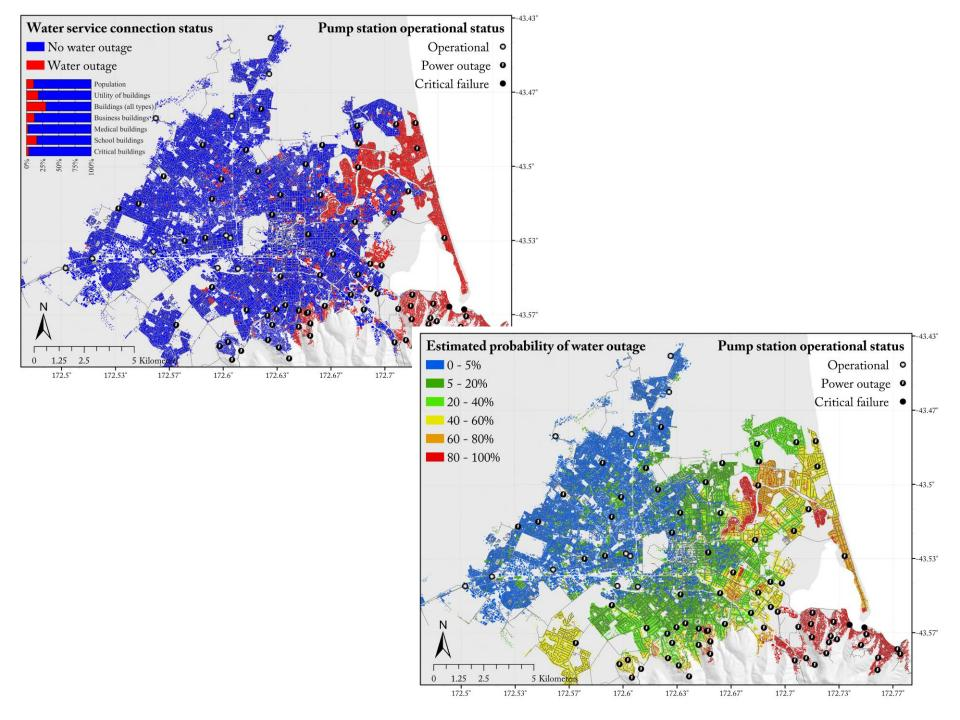
- Potable water (with CCC)
 - Development of seismic fragility models from Complete Canterbury earthquake sequence dataset
 - Development of system recovery tool for Christchurch network

 Complete

- Wastewater (with CCC)
 - Dataset collation from Canterbury earthquake sequence and fragility model development Early 2019
- Stormwater Resilience (with AC)

Complete

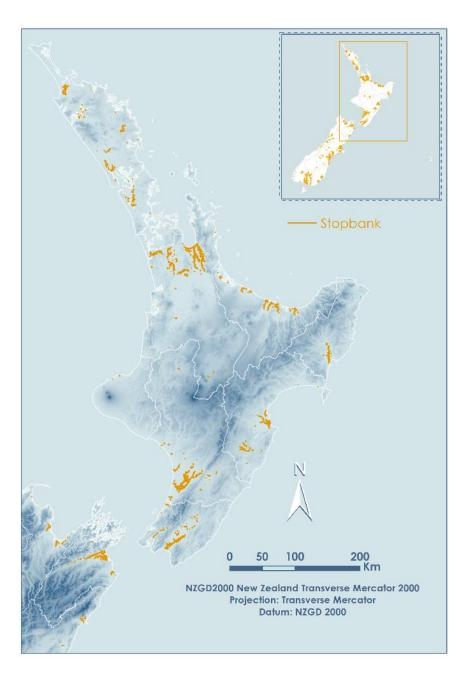
- Technical resilience framework for pipe networks
- Resilience indicators for network structure Complete

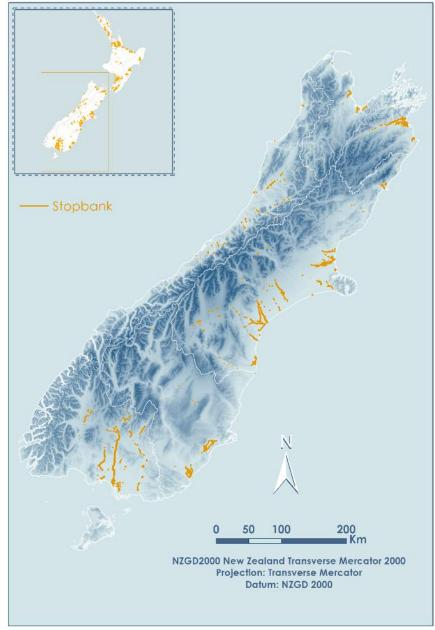


Flood + Flood Defence

- Flood Defence (River Managers and Tasman DC)
 - NZ Inventory of Stopbanks (NZIS) v1
 Complete
 - NZIS Geotechnical data and incident database End 2019
 - Influence of undocumented stopbanks on flood routing and catchment performance

 Early 2019
 - Stopbank failure mode modelling
- Infrastructure flood vulnerability models





Telecommunications

Mid 2019

• Telecommunications performance in Canterbury and Kaikōura EQs (Chorus)

 Framework for dynamic reconfiguration of wired and wireless communication systems

End-to-End Simulation

National Scale Interdependent Infrastructure Model

COMPLETE

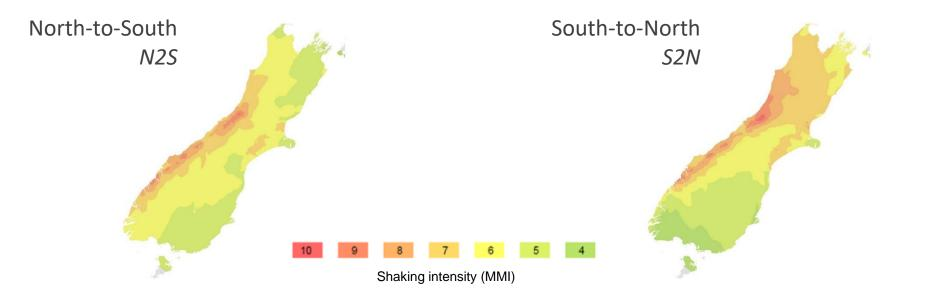
 Incorporation of electric power network process models into interdependency models

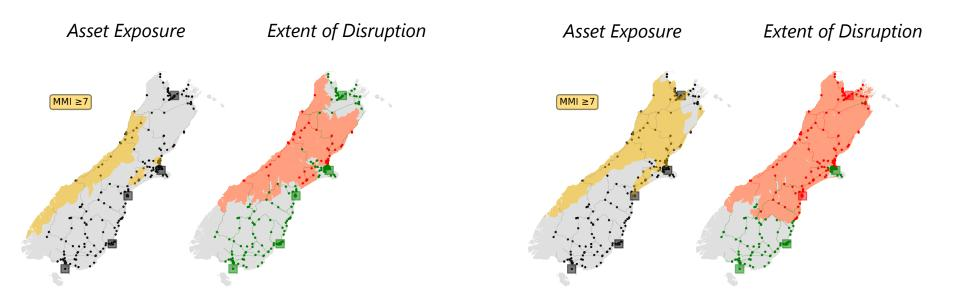
Linkage of model outputs into MERIT

Test Case – Corridor Forums

City scale interdependency modelling

End 2019





Socio-economic

COMPLETE

- Critical infrastructure impacts & adaptations in small towns (CDEM SI, CELG)
 - Kaikoura earthquake

• Evacuation behaviour in Auckland (AC)

2019-2020

Transient Population Model (CDEM SI)

Mid 2019

 Marae adaptations following infrastructure outages (various iwi)